Central Control Database for the HamSCI Personal Space Weather Station

William D. Engelke¹, Cole Robbins¹, Nicholas Muscolino¹, Anderson Liddle¹, Travis Atkison¹, and Nathaniel A. Frissell²

¹The University of Alabama, Tuscaloosa, Alabama, USA

²The University of Scranton, Scranton, Pennsylvania, USA

Contributed Abstract for: 2022 TAPR DCC

The Ham Radio Science Citizen Investigation (HamSCI) Personal Space Weather Station (PSWS) is a modular ground-based platform for studying the geospace environment using ground magnetometers, medium frequency (MF) and high frequency (HF) radio receivers, Global Navigation Satellite System (GNSS) receivers, and very low frequency (VLF) radio instruments. The PSWS is a citizen science-based project, designed and developed as a partnership between the international amateur (ham) radio community and professional academic researchers. Data from each PSWS node is sent via internet to a public Central Control System, where the data can be easily downloaded by researchers. In this presentation, we discuss the architecture and show the features of the HamSCI PSWS Central Control System.





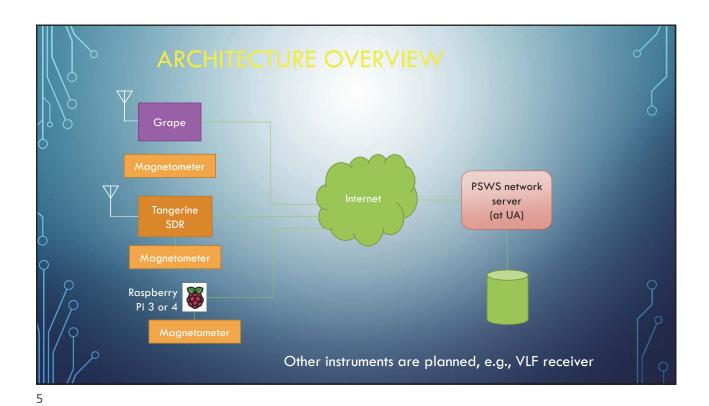
PERSONAL SPACE WEATHER STATION PROGRESS REPORT

- Included design of 2 new software defined radios (one inexpensive, one high performance), plus a web site to hold collected data. Both radios use GPSDO.
- To be used for studying ionosphere via Doppler shift in WWV and other phenomena

3

STATUS

- The inexpensive SDR (CWRU) is designed and is in final preparation
- The high performance SDR (TAPR) was delayed by about 2 years due to COVID supply chain, but we now have the parts!
- The magnetometer is in production, announcement at DCC Charlotte
- The software for all the systems is ready for testing; all open source \circ
- The web site is in beta testing now

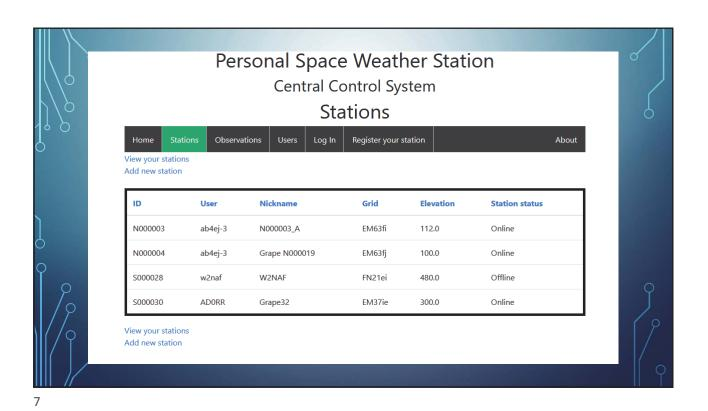


Personal Space Weather Station
Central Control System

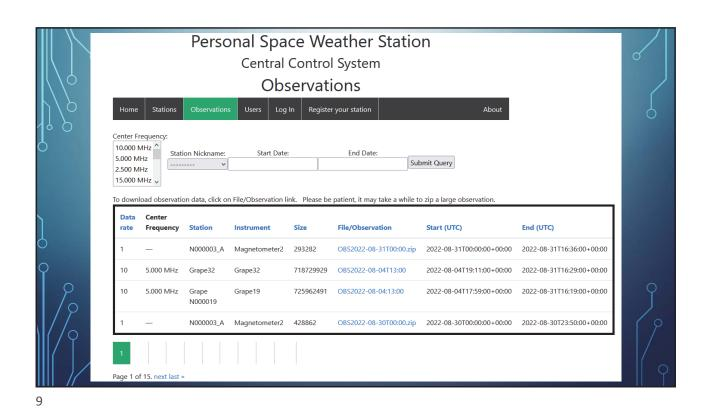
Home Station Observations Users God in Register your station

Welcome User 18 kej 3 Log out

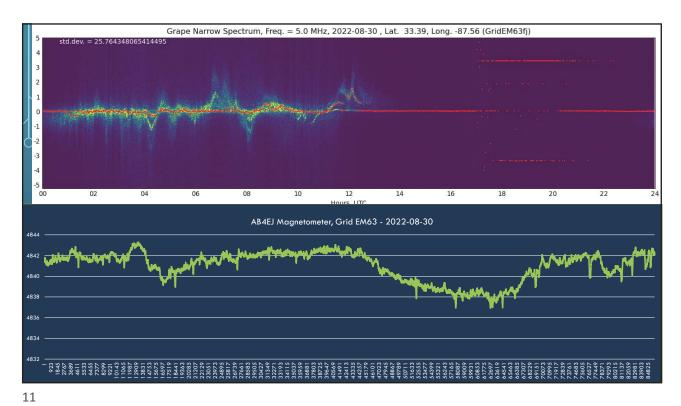
How Table Of the State Of



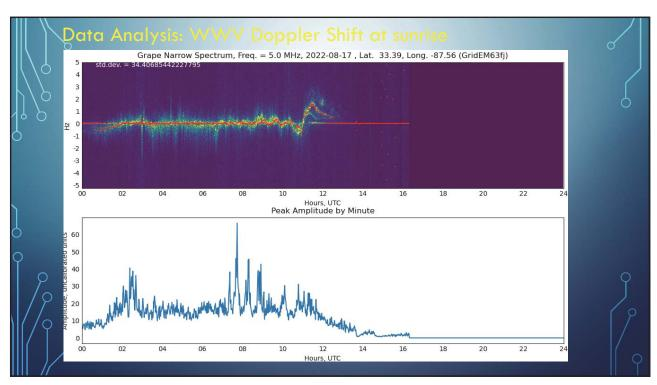


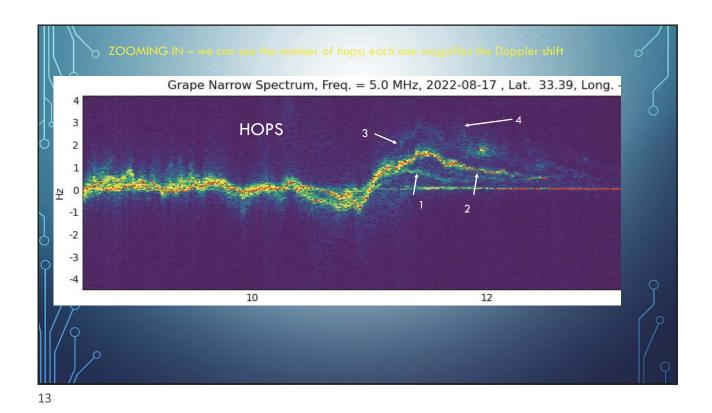


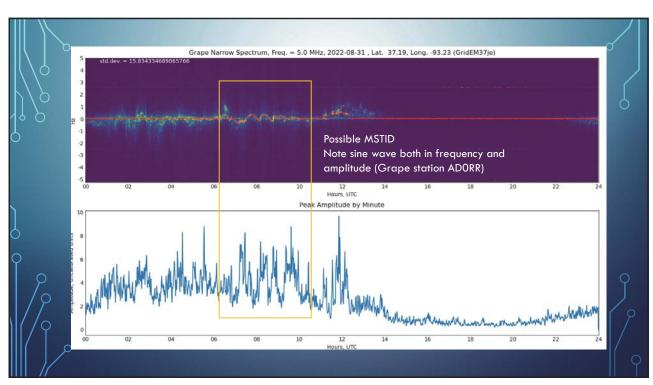


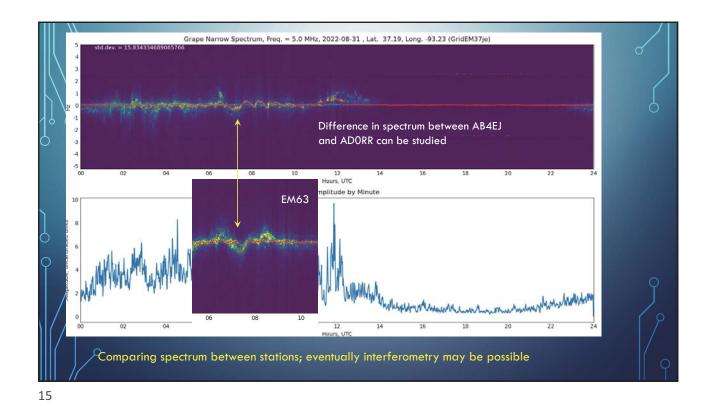




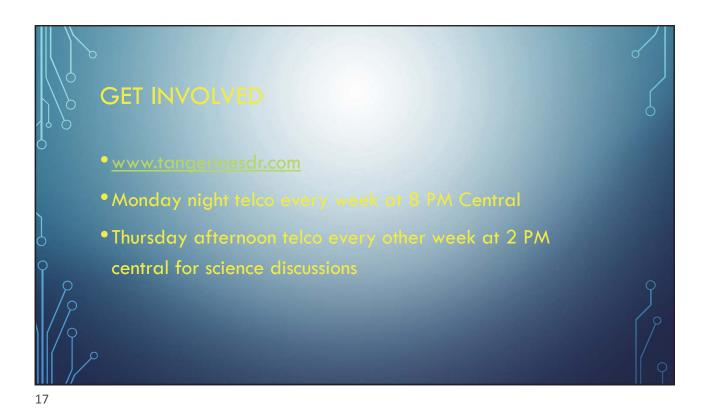














ACKNOWLEDGEMENTS NASA Gramts 80NSSC21K0002 and 80NSSC21K1772 Virginia Tech SuperDARN plotting software: https://zenodo.org/record/3727269 SuperDARN data: https://link.springer.com/article/10.1007/BF00751350 Thanks to Virginia Tech SuperDARN team for use of the North America data